Suburb Profile Report

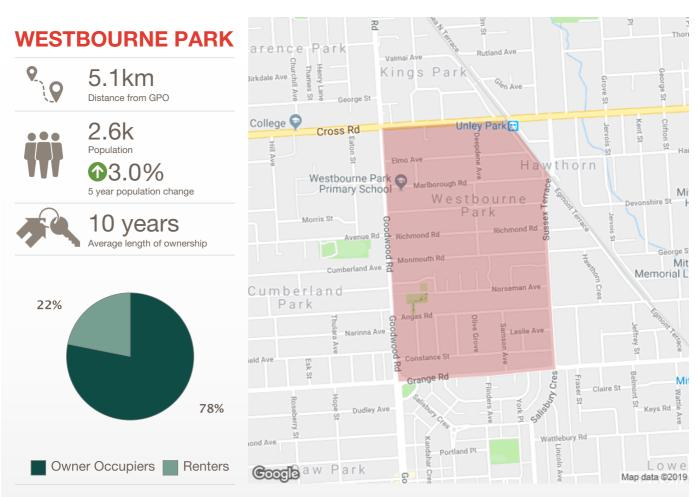
Westbourne Park SA 5041

Prepared on: 09 August 2019

Prepared by:	Christos Raptis	
Phone:	0407 836 954	
Email:	christos@raptisrealestate.com.au	







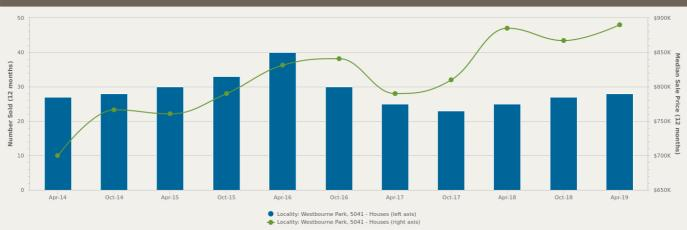
The size of Westbourne Park is approximately 0.9 square kilometres. It has 1 park covering nearly 0.7% of total area. The population of Westbourne Park in 2011 was 2,481 people. By 2016 the population was 2,556 showing a population growth of 3.0% in the area during that time. The predominant age group in Westbourne Park is 40-49 years. Households in Westbourne Park are primarily couples with children and are likely to be repaying \$1800 - \$2399 per month on mortgage repayments. In general, people in Westbourne Park work in a professional occupation. In 2011, 74% of the homes in Westbourne Park were owner-occupied compared with 75.5% in 2016. Currently the median sales price of houses in the area is \$890,000.

#	ß	SS	Ð
Total dwellings	Total new listings*	Median Value	Total number currently listed
725	32	\$850,344	1
202	11	\$316,582	7

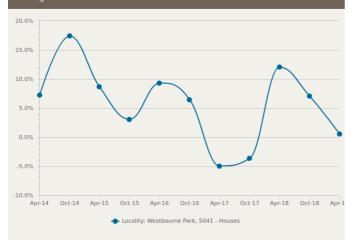


HOUSES: FOR SALE

Number Sold vs. Median Sale Price



Change in Median Price

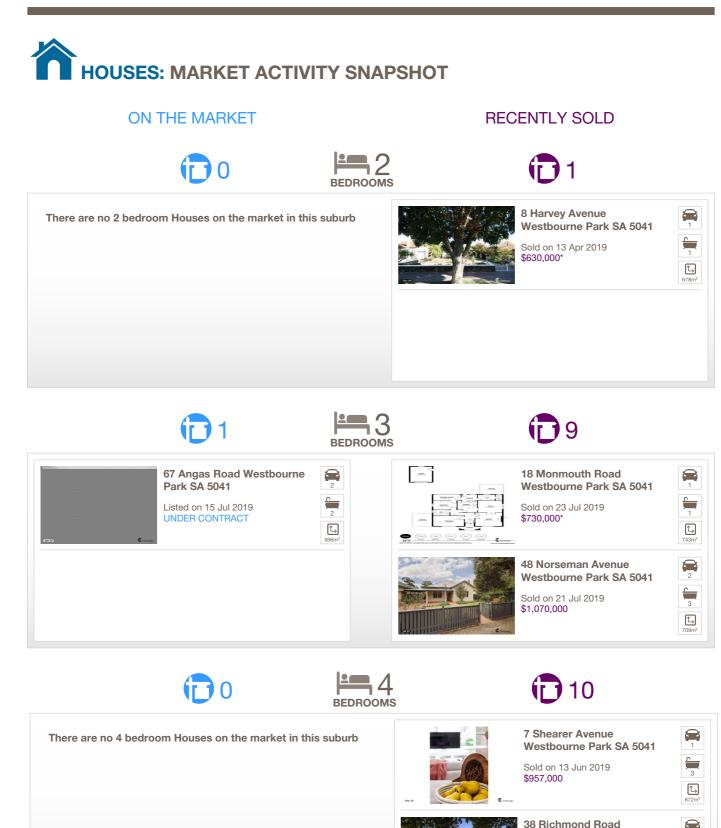


Average Days on Market vs. Average Vendor Discount



Upper Quartile Price*	\$1,032,500	The 75th percentile sale price of sales over the past 12 months within the suburb.
Median Price*	\$890,000	The middle sale price of all transactions recorded over the past 12 months within the suburb. Note that sale prices lower than \$10,000 and higher than \$80,000,000 are excluded from the analysis.
S Lower Quartile Price*	\$717,500	The 25th percentile sale price of sales over the past 12 months within the suburb.





= number of houses currently On the Market or Sold within the last 6 months *Agent advised

09 August 2019

1

1

Westbourne Park SA 5041

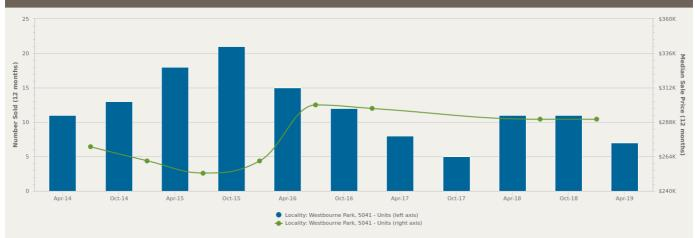
Sold on 13 Jun 2019

\$1,112,500



UNITS: FOR SALE





Change in Median Price



Average Days on Market vs. Average Vendor Discount

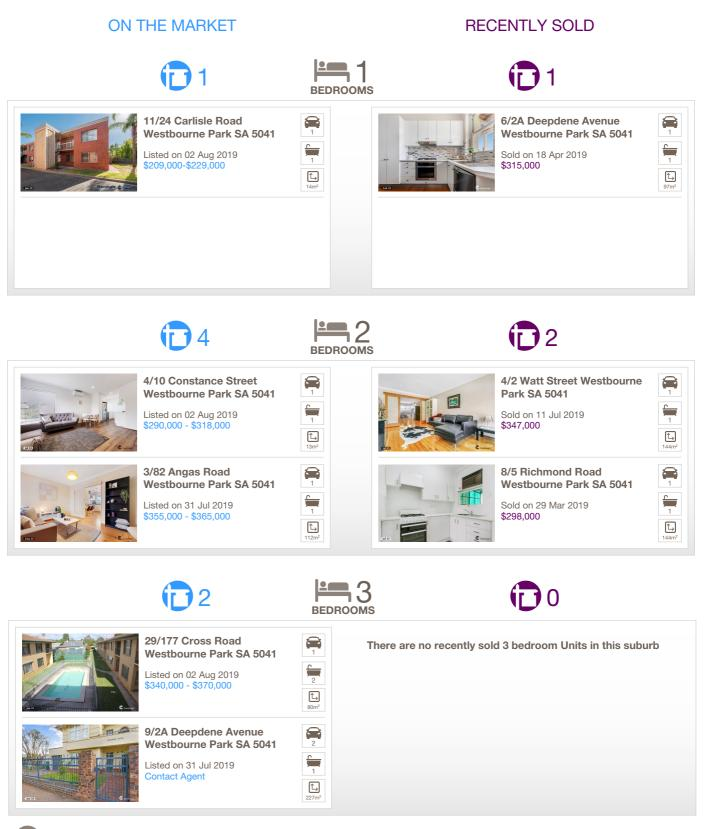


1	\$\$\$ Upper Quartile Price*	\$342,250	The 75th percentile sale price of sales over the past 12 months within the suburb.
	\$ Median Price*	\$290,000	The middle sale price of all transactions recorded over the past 12 months within the suburb. Note that sale prices lower than \$10,000 and higher than \$80,000,000 are excluded from the analysis.
\downarrow	S Lower Quartile Price*	\$260,750	The 25th percentile sale price of sales over the past 12 months within the suburb.
•	*Statistics are calculated ove	er a rolling 12 month period	





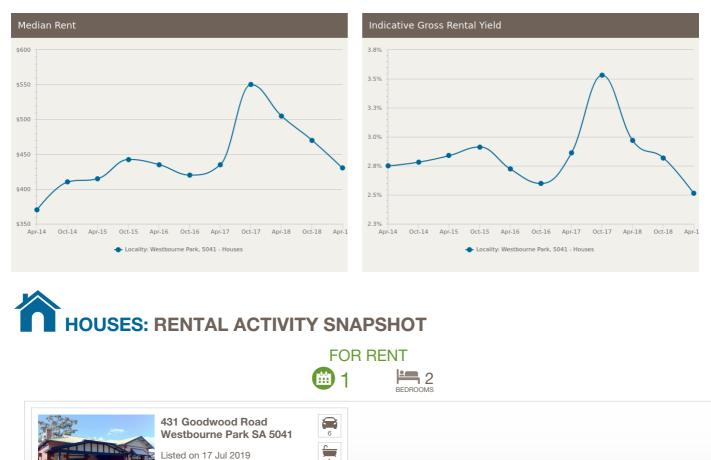
UNITS: MARKET ACTIVITY SNAPSHOT

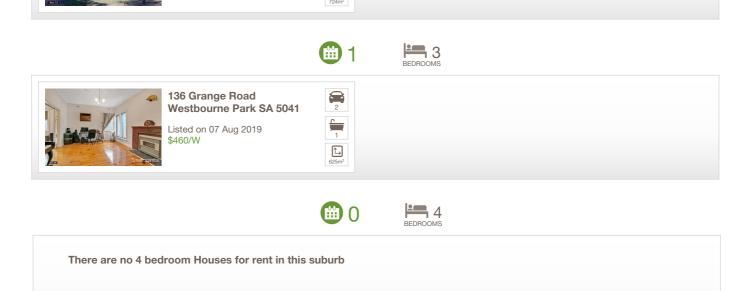


= number of units currently On the Market or Sold within the last 6 months



HOUSES: FOR RENT





î.,

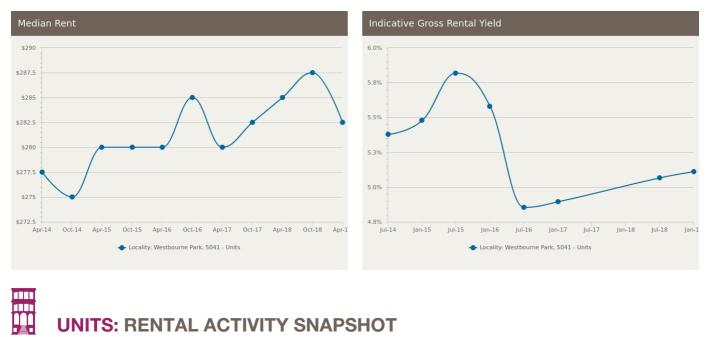
= number of houses observed as On the Market for Rent within the last month

09 August 2019

/W



UNITS: FOR RENT



FOR RENT

There are no 1 bedroom Units for rent in this suburb

2 **1**2 BEDROOMS 2/10 Constance Street 9/173 Cross Road 1 Westbourne Park SA 5041 Westbourne Park SA 5041 1 Listed on 30 Jul 2019 Listed on 30 Jul 2019 \$290/W \$295/W ĵ_) î., e. **I** 3 **())** BEDROO There are no 3 bedroom Units for rent in this suburb

= number of units observed as On the Market for Rent within the last month

09 August 2019

....



▶ DISCLAIMER

CoreLogic Disclaimer

Whilst all reasonable effort is made to ensure the information in this publication is current, CoreLogic does not warrant the accuracy or completeness of the data and information contained in this publication and to the full extent not prohibited by law excludes all for any loss or damage arising in connection with the data and information contained in this publication.

The listing prices shown represent the first and last listing price CoreLogic recorded in the advertising campaign for the property. In some instances we may have derived the price from the advertisement text. Where we have been unable to derive the price from the advertisement text (for example "Auctions"), the discount calculations will be unavailable.

Census statistics are provided by the Australian Bureau of Statistics (ABS) available at http://www.abs.gov.au/ under Creative Commons Attribution 2.5 (http://creativecommons.org/licenses/by/2.5/au/legalcode).

State Government Copyright Notice and Disclaimer

SA - © 2019 Copyright in this information belongs to the South Australian Government and the South Australian Government does not accept any responsibility for the accuracy or completeness of the information or its suitability for purpose.

Publisher

RP Data Pty Ltd trading as CoreLogic Asia Pacific ABN 67 087 759 171 P: 1300 734 318 E: support@corelogic.com.au